
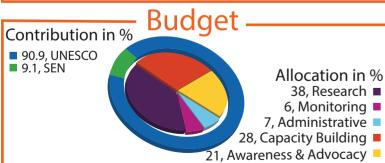
## Landslide Environmental Virtual Observatories (L-EVO)

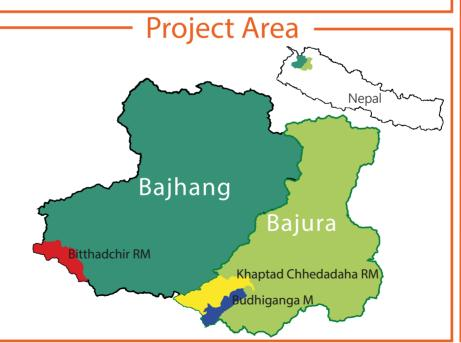


## Objectives

- Enhance usability of hydro-met data,
- Improve awareness of the local stakeholders and communities on climate threats and risk reduction,
- Strengthen linkages between communities and policymakers for disaster risk reduction,
- Popularize project outcomes through digital and print media,
- Enhance capacities of communities, students and citizen scientists.







## **Activities**



Hoarding Boards



5 Eco Clubs



Radio Programs



News Articles



Graduate Level Theses



Policy Briefs



Videos

9



**Monitoring Stations** 

7 - Rainfall/Temperature
1 - Automatic Weather Station
1 - River Water Level



unesco

